

GeoSeer, A Global Search Engine for OGC Services

Jonathan Moules

INSPIRE Workshop, Ispra, July 2019

- GeoSeer
- Statistics
- What Works
- Problems
- Summary/Conclusions



GeoSeer



GeoSeer

The spatial data search engine

Search over **1.4 million** distinct spatial **WMS**, **WFS**, **WCS**, and **WMTS** layers hosted on over **190,000 services** from around the world.

Search!

Search Tips

British Columbia or geology **Australia** or rivers **Asia** - Search spatially.

tree preservation **27700** - Include an EPSG code to prefer results in that projection.

arbol Spain - Not all layers are in English, try the official language.

wcs Germany chart - Search for a specific service (wcs, wmts, wfs, wms). We'd suggest only including one service in a search.
 York - "New York" - Standard search features are supported too. Exact phrase searching (wrap with ") and exclude (prefix with -) wms (Alps | Himalayas) - Boolean logic - by default GeoSeer puts an AND between all your search terms meaning all terms are mandatory in the result. You can use OR (with the pipe: |) instead to expand the search results, and brackets () for grouping.

Latest blog post: 2019-04-09 - GeoSeer API Goes Live

Blog RSS Feed 🔊



Portals as Seeds

Portal Type	Number	Appx. Number of Services
CKAN	194 Instances	10,000*
CSW	151 Instances (481 – June 2019)	21,000
http://opendata.arcgis.com	-	800
http://inspire-geoportal.ec.europa.eu	-	13,000+
GeoSeer	-	186,170

Table shows the **approximate** number of live distinct Services that can be found within a certain data-portal or type of data-portal (April 2019)

- * Over a third of these are the US NOAA
- + Over half of these are one German Agency (www.geoportal.rlp.de)



GetCapabilities Documents

```
k?xml version="1.0" encoding="UTF-8"?><WMS Capabilities xmlns:inspire vs="http://inspire.ec.europa.eu/
schemas/inspire vs/1.0" xmlns:inspire common="http://inspire.ec.europa.eu/schemas/common/1.0"
version="1.3.0" updateSequence="82548" xmlns="http://www.opengis.net/wms" xmlns:xlink="http://
www.w3.org/1999/xlink" xmlns:xsi="http://www.w3.org/2001/XMLSchema-instance" xsi:schemaLocation="http://
www.opengis.net/wms http://msmap1.atkinsgeospatial.com:8080/geoserver/schemas/wms/1.3.0/
capabilities 1 3 0.xsd http://inspire.ec.europa.eu/schemas/inspire vs/1.0 http://inspire.ec.europa.eu/
schemas/inspire_vs/1.0/inspire_vs.xsd">
  <Service>
    <Name>WMS</Name>
    <Title>Scottish Government - Marine Scotland Maps - Web Map Service</Title>
    <Abstract>An OGC compliant Web Map Server used to deliver spatial data to the National Marine Plan
Interactive (NMPi) web mapping application and associated services. If using this service in desktop GIS,
you must ensure you have appropriate licences for any layers.</Abstract>
    <KeywordList>
      <Keyword>WFS</Keyword>
      <Keyword>WMS</Keyword>
      <Keyword>GEOSERVER</Keyword>
      <Keyword>MARINE</Keyword>
      <Keyword>SCOTLAND</Keyword>
      <Keyword>NMP</Keyword>
      <Keyword>NMPI</Keyword>
      <Keyword>NATIONAL</Keyword>
      <Keyword>PLAN</Keyword>
    </KeywordList>
    <OnlineResource xlink:type="simple" xlink:href="http://wms.marine.gov.scot"/>
    <ContactInformation>
      <ContactPersonPrimary>
        <ContactPerson>Marine Planning Team</ContactPerson>
        <ContactOrganization>Marine Scotland</ContactOrganization>
      </ContactPersonPrimary>
      <ContactPosition/>
      <ContactAddress>
        <AddressType>Work</AddressType>
        <Address>1A(S), Victoria Quay</Address>
        <City>Edinburgh</City>
        <StateOrProvince/>
        <PostCode>EH6 6QQ</PostCode>
        <Country>Scotland</Country>
      </ContactAddress>
      <ContactVoiceTelephone>0131 244 7479</ContactVoiceTelephone>
      <ContactFacsimileTelephone>0131 244 7163/ContactFacsimileTelephone>
      <ContactElectronicMailAddress>marinescotland@gov.scot</ContactElectronicMailAddress>
    </ContactInformation>
    <Fees>NONE</Fees>
    <AccessConstraints>This view service is provided for Marine Scotland Maps (maps.marine.gov.scot).
Consult Marine Scotland Information (marine gov scot) and metadata for licensing informations/
```

Postprocessing

- Data cleaning
- De-duplication
- Location Extraction
- Meaningless layer removal
- "Merging" layers (i.e. WMS + WFS)



What works

Data Portals

- GetCapabilities Everything in "one" place
- They're (kind of) curated
- API's
 - Discovery Standards
 - Proprietary but reverse engineered

Discovery Standards are Good

- CSW Standard
- CKAN API

Large deployments of these

"GetCapabilities" Document

- Title
- Name
- Abstract
- Metadata
- Keywords
- Bbox
- Etc.



Problems



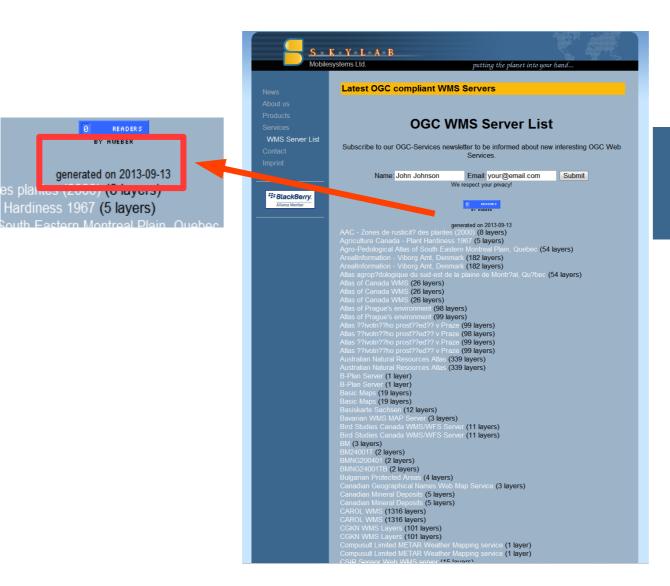
READERS BY AWEBER

generated on 2013-09-13

es platico (2000) (o iayoro)

Hardiness 1967 (5 layers)

Outdated lists



Total Number of Servers: 994 Total Number of Layers: 339254

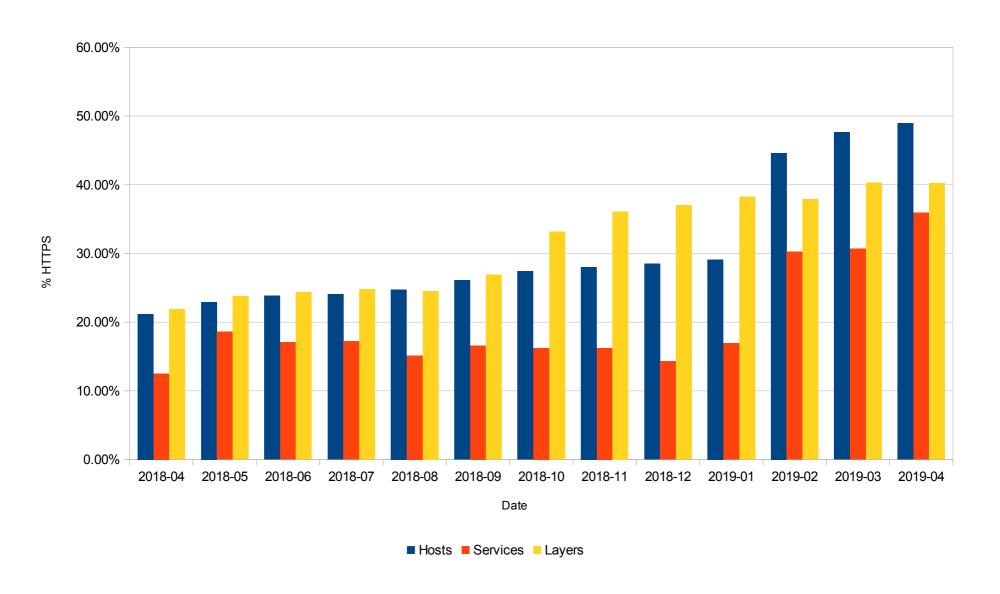
Not found 965 4 Worked

4 of 969 worked! (0.4%)

(and 2 of the 4 are the same!)



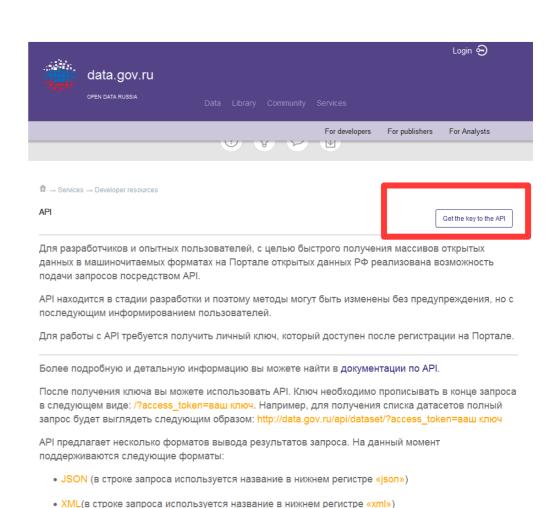
HTTP (insecure) vs HTTPS (secure)





"Registration Required"

- Data Portals
- OGC Services



Other Portals

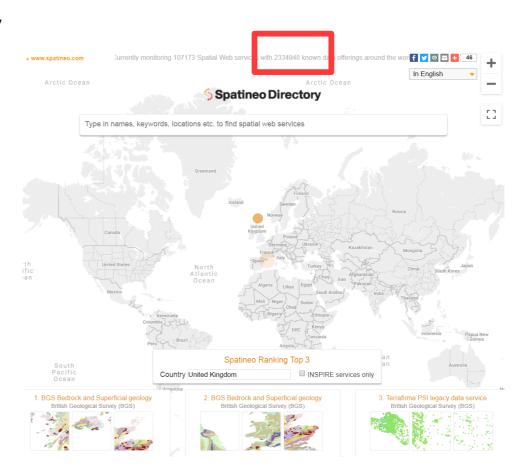
- DKAN
 - No Discovery API
- Bespoke Portals

De-jure over De-facto

- ArcGIS "Geoportal"
- inspire-geoportal.ec.europa.eu –
 CSW
- (Not so much an issue for OGC Services)

Duplicates / Default Data

- Same data across many services
- One organisation had over 2 million layers!
- Common Default data
 - Spearfish
 - TOPP
 - SF
 - TIGER
 - etc

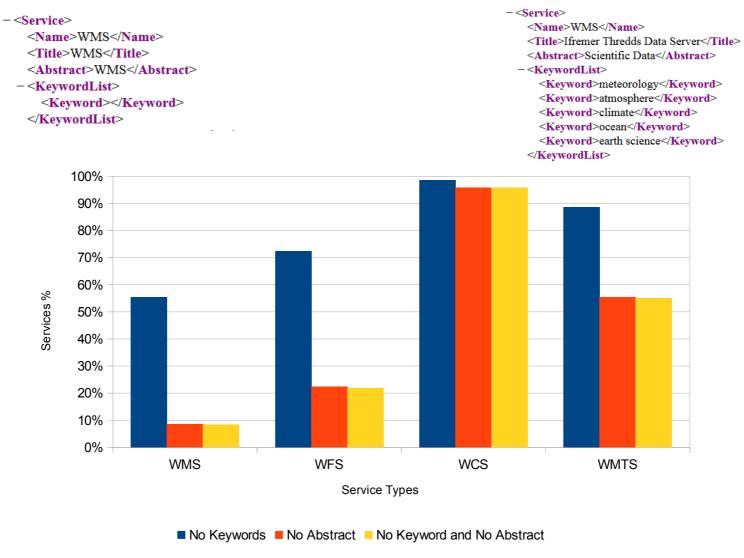


Metadata

- No-one bothers!
- Internal metadata is better
 - Less to crawl
 - No need to "glue" things together
 - High Reliability
 - Less bitrot
 - All in "one place"; i.e. adding to QGIS



Service Metadata



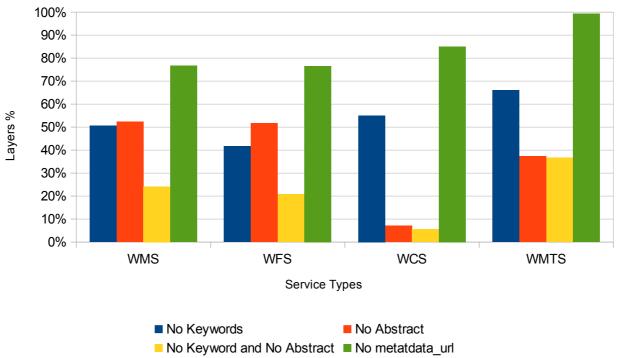
Metadata at the service level



Layer Metadata

```
<Name>mass_concentration_of_chlorophyll_a_in_sea_water</Name>
<Title>mass_concentration_of_chlorophyll_a_in_sea_water</Title>
<Abstract>mass_concentration_of_chlorophyll_a_in_sea_water</Abstract>
```





Metadata at the layer level



Layer Metadata - Abstracts

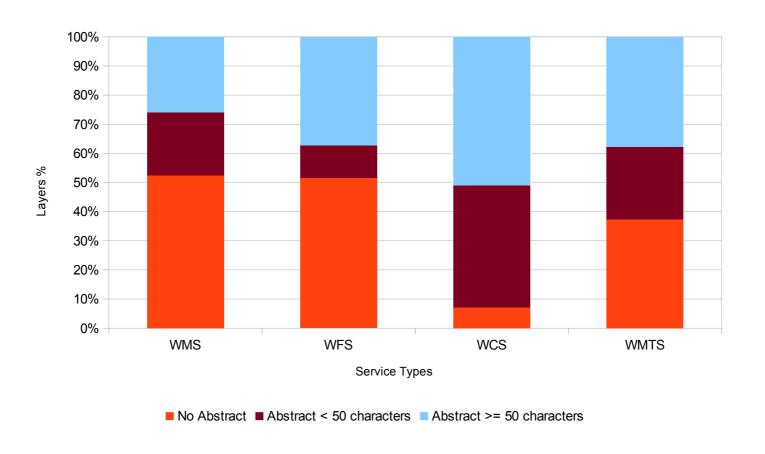


Table showing Layer percentages with meaningful abstracts, grouped by Service Type

"Meaningless" layers

- Title
 - No Title
 - Title is a random string of gibberish
- No Abstract or Keywords
- 237,382 "meaningless" layers removed for June 2019

Poorly Configured Servers

- Declared GetCapabilities_url is wrong
 - Missing scheme
 - Localhost,
 - Otherwise invalid731 services (~0.3%)
- Bad XML / Exceptions
- No Fee/Access Constraint info provided (~50%)
- INSPIRE Of 28,078 services that mention "inspire", 6,403 (~22%) don't have an ExtendedCapabilities

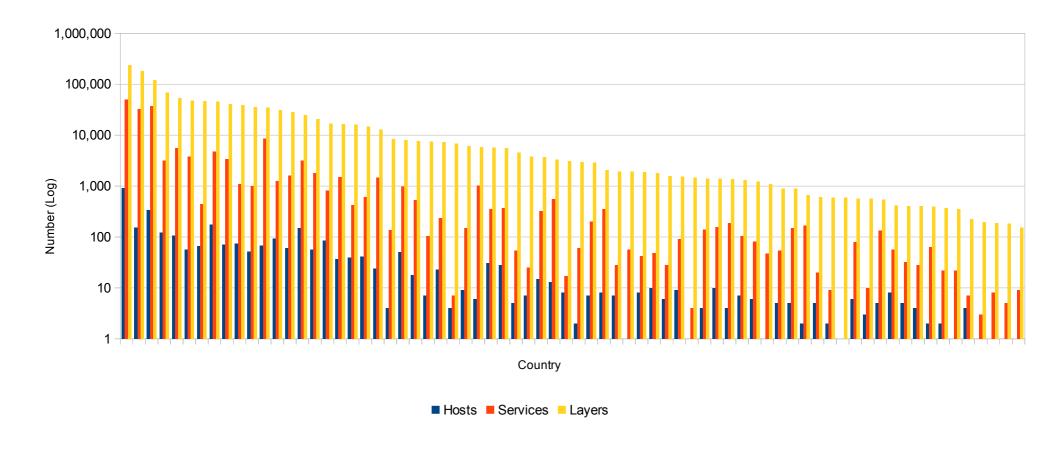
Other things

- Unreliable Services
 - Offline during the crawl = not in the index
- Language barrier



Statistics



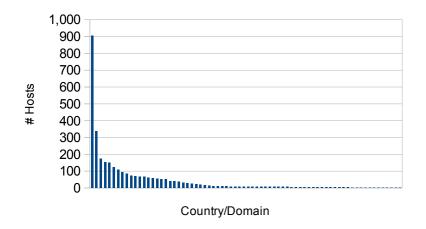


Number of Hosts, Services, and Layers per Country (URL domain). Highlights the different national strategies in deployment.

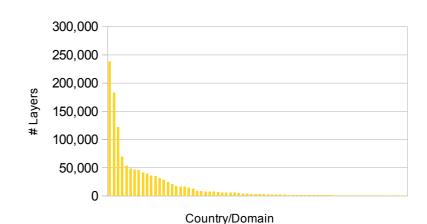
.us, .gov, .edu merged .scot, .wales, .uk merged .brussels, .br merged .int, .eu, .com, .net, .org Not included



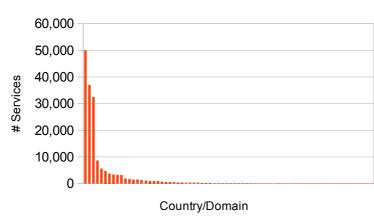
Histograms



Services
49800
36940
32361
8577
5570
4717
3753
3405
3163
3150



Hosts
905
337
174
152
150
123
107
94
84
74



.us	238,126
.fr	183,148
.de	121,749
.nl	69,225
.es	53,548
.pl	48,041
.ar	46,265
.ca	45,523
.it	40,872
.no	39,114

Country # Layers



Summary/Conclusions

- Service providers don't make it easy!
- A UUID would help with de-duplication
- Can't rely on People/Organisations creating metadata

Questions?

OGC Search Engine: www.geoseer.net

Contact: jonathan.moules@geoseer.net