# Status report MIG subgroup 2016.5 Priority list of datasets for e-Reporting

Stefan Jensen Darja Lihteneger



## The 4 task areas

### 1. Manage and update the priority list of eReporting datasets

**UPDATED** priority dataset version 2.1

https://ies-svn.jrc.ec.europa.eu/projects/2016-5/wiki/

### 2. Make data available as is

MS to publish from 15.5.2018 onwards in the INSPIRE Geoportal

### 3. Common and interoperable European data models

Stepwise by per reporting obligation/data ... based on demand and reporting deadlines

### 4. Monitoring the availability of pan-European datasets

Through the EU Geoportal <a href="https://inspire-geoportal.ec.europa.eu/pdv">https://inspire-geoportal.ec.europa.eu/pdv</a> home.html

# Task 1: Updates of the PDS list

### Pan European Datasets

153							
3	Reference datasets						
	7.02 Population - densely populated built-up areas						
	23.01	23.01 Biogeographical regions (pan-European dataset)					
	46.01 Biogeographical regions (national datasets)						
86	Data for reporting obligation						
	61	Datasets - mandatory					
	15	Datasets - optional in reporting obligation					
	1	Dataset or reference					
		17.01 FD units of management or reference to WFD river basin districts					
	5	Attribute (reported as attribute in another dataset when applicable)					
	1	Document					
		37.01 Areas exempted from permission of dumping waste					
	3	Reference (to national published data)					
		16.01 FD flood risk zones low probability scenario					
		16.02 FD flood risk zones medium probability scenario					
		16.03 FD flood risk zones high probability scenario					

- Categorisation of datasets (reference data, reported data)
- Responsibility
- Expected reporting form
- References to datasets in other legislation
- Reference to Reporting obligation (as in Reportnet ROD)
- Mapping to INSPIRE themes

Keyword proposals from the code list



	27/05/2019		Trends since 27/05/2019*	16/03/2020	
Country	Metadata	Download services	Download services	Metadata	Download services
Austria	76	66	<b>↑</b>	92	87
Belgium	104	33	个个	164	99
Bulgaria	0	0	个个	121	84
Croatia	6	0	_	15	1
Cyprus	5	5	**	5	0
Czech Republic	39	4	个个	41	25
Denmark	38	1	个个	50	47
Estonia	21	1	_	21	3
Finland	19	7	$\uparrow$	18	16
France	105	0	<b>^**</b>	99	7
Germany	65	40	**	103	24
Greece	0	0	个个	54	54
Hungary	12	0	_	20	2
Iceland	2	2	_	2	2
Ireland	9	0	-	39	0
Italy	12	0	_	43	3
Latvia	0	0	<b>↑</b>	34	11
Liechtenstein	0	0	_	0	0
Lithuania	0	0	个个	75	66
Luxembourg	67	58	<b>↑</b>	77	77
Malta	54	50	_	54	54
Netherlands	41	12	<b>↑</b>	68	39
Norway	9	1	_	14	1
Poland	0	0	<b>↑</b>	46	6
Portugal	223	21	_	135	26
Romania	21	9	_	27	9
Slovakia	12	2	个个	52	20
Slovenia	4	1	$\uparrow$	9	6
Spain	81	79	**	85	0
Sweden	24	0	个个	75	55
Switzerland	0	0	-	0	0
Total	1049	392		1638	824

# **Task 2:**

Where do they come from?

Status by Member State

Which topic do they represent?

Status by theme (legislation)

Legislation	#Metadata 27.5.2019	#Metadata 16.3.2020	#Download services 27.5.2019	#Download services 16.3.2020	Key directive popular name
directive 1999/31/ec	5	12	1	4	
directive 2000/60/ec	359	433	128	192	Water Framework Directive
directive 2002/49/ec	250	314	89	214	Noise Directive
directive 2006/21/ec	2	1	7	4	
directive 2006/7/ec	20	12	21	12	
directive 2007/60/ec	208	265	71	75	Floods Directive
directive 2008/50/ec	76	96	19	31	Ambient Air Quality Directive
directive 2008/56/ec	24	59	13	37	
directive 2009/147/ec	58	77	38	47	Birds Directive
directive 2010/75/eu	15	31	2	12	
directive 2012/18/eu	12	17	4	9	
directive 86/278/eec	5	10	0	2	
directive 91/271/eec	67	91	18	50	Urban Waste Water Treatment Directive
directive 91/676/eec	29	38	13	20	
directive 92/43/eec	102	125	60	77	Habitats Directive
directive 98/83/ec	11	16	3	9	
EEA annual work programme	61	46	25	30	Largely Nationally Designated Areas CDDA
national legislation	15	17	7	10	
recommendation 2014/70/EU	4	5	1	1	
regulation (EC) 166/2006	21	52	6	28	
regulation (EU) 1143/2014	7	20	1	15	
regulation (EU) 2017/852	2	3	0	1	



### + Hover over a country selarus ed Kingdom d Nethur Ukraine Kazakhst Georgia Uzbekistan Armenia Turkey Turkmenistan Tunisia Syria Afghanista Lebanon Iran Morocco. Leaflet | Credits: @ OpenStreetMap contributors | EC-GISCO, @ EuroGeographics for the administrative boundaries (disclaimer)

### INSPIRE Geoportal Data Set Statistics

1586

845
Downloadable Data Sets

837
Viewable Data Sets

Spatial scope coverage:

# Task 2/4:

Change in download services since 16.3.20

BG 84 > 3 FR 9 > 0 ES 0 > 85 SE 55 > 19

### **Select a COUNTRY**



Portugal	🖹 136   🚣 56   🧆 71
Romania	27   ★ 10   ◆ 10
Slovakia	🖹 57   🚣 18   🥥 17
Slovenia	<b>1</b> 9   <b>1</b> 0 <b>1</b> 0 0
Spain	<b>1</b> 85   <b>3</b> 84 <b>1</b> 85 85
Sweden	<b>19                                     </b>
+ Switzerland	<b>□</b> 0  <b>3</b> 0  <b>3</b> 0

\* status 17.06.2020



# Task 2 - Summary

### **Key observations:**

2 (3) EU Member States – Cyprus and Ireland (France) still without any download services (down from 6 MS in June 2019)

Further 8 EU Member States (Bulgaria, Estonia, Hungary, Italy, Poland, Romania, Slovenia) provide 10 or less downloadable datasets

Still an overall lack of download services

(Missing references between services and data sets should by now have been fixed)

Different approaches regarding spatial data extent (local, regional, national)

"As-is" data provided in diverse formats and service type (e.g. URL, ATOM feed, WFS)



# Task 3: Common and interoperable European data models

# Harmonised data models – information on INSPIRE 2016.5 wiki

- CDDA Nationally Designated Areas
- Referencing INSPIRE in environmental reporting
- EU Registry on Industrial Sites
- Species distribution (reporting under the Invasive Alien Species Regulation)
- Natural Risk Zone (reporting under the Floods Directive) (on-going)

Latest calls for reporting obligations – reporting data flows



https://www.eionet.europa.eu/

### Other harmonised reporting data flows including spatial information according to INSPIRE



**EUROPEAN AIR QUALITY PORTAL** 

https://aqportal.discomap.eea.europa.eu

Water Framework Directive reporting data flows

http://cdr.eionet.europa.eu/help/WFD

**Environmental Noise directive** (under development)



# Task 3: Scope of the END reporting data model

INSIDE URBAN AREA

**Roads**, **railways**, **airports** and **industries** inside urbanised areas — called agglomerations — with a population exceeding 100 000 inhabitants and a population density such that the Member State considers it to be an urbanised area.

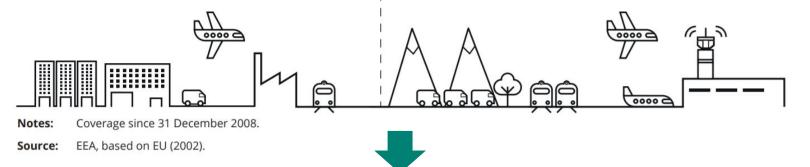
**OUTSIDE URBAN AREA** 

Major roads > 3 000 000 passages/year

Major railways > 30 000 passages/year

Major airports > 50 000 movements/year

### Noise sources



Strategic noise mapping (noise contours and exposure data)

Noise action plans

Scope of END data model harmonisation

# Noise pollution management in the MS / countries:

### **Request for detailed high-scale data:**

Terrain, transport (networks, transport flow), buildings, land cover / land use, population, industrial sites, ...

Noise modelling
Action plans
Implementing measures
Information dissemination to public





Reported data according to the common harmonised END data model

- Competent authorities
- Noise limit values
- Major roads, major railways, major airports, agglomerations
- Strategic noise maps
- Noise control programmes
- Noise action plans, quiet areas

# Task 3: END – INSPIRE alignment

### Based on legal basis:

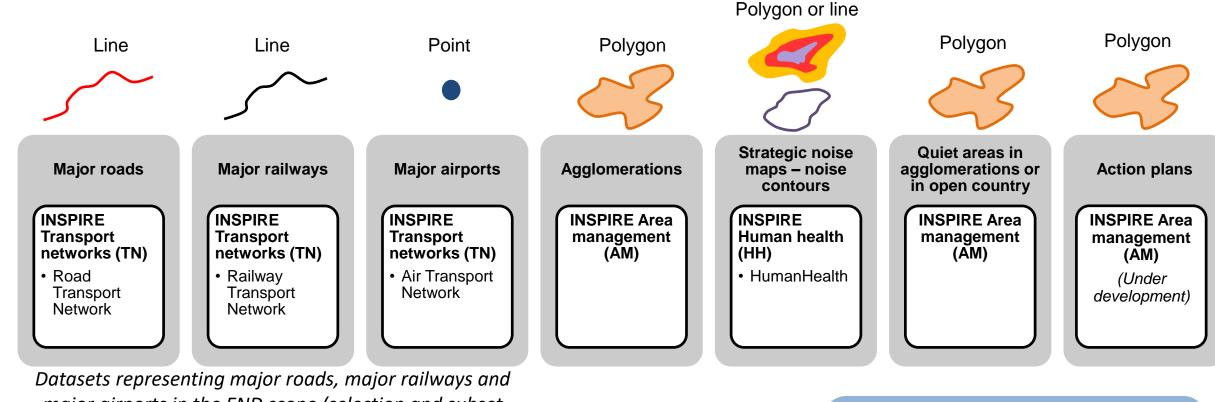
- Environmental Noise Directive 2002/49/EC
- INSPIRE Directive 2007/2/EC
- Regulation on the alignment of reporting obligations (legislation related to environment) (EU)
   2019/1010

### Data model:

- Includes new END content requirements
- Harmonises strategic noise maps
- Includes structured information for summary of action plans and quiet areas
- Includes spatial information based on INSPIRE data models
- Stronger use of object identifiers (INSPIRE external spatial object identifiers, thematic identifiers)
- In preparation Reporting Implementing Rules
- Reporting data flow to Reportnet 3.0 in 2022 (strategic noise maps)



# Task 3: END data model – spatial information



Datasets representing major roads, major railways and major airports in the END scope (selection and subset (modified) of geospatial transport networks data)

# INSPIRE spatial data theme Selected for END reporting purpose

Strategic noise maps – exposure data: possibility to report at different spatial units: LAU, agglomeration, airport, NUTS 2, NUTS 3 or country

### References to other geospatial data

### Reference to:

- Country
- Units of NUTS / LAU

### Applicable to:

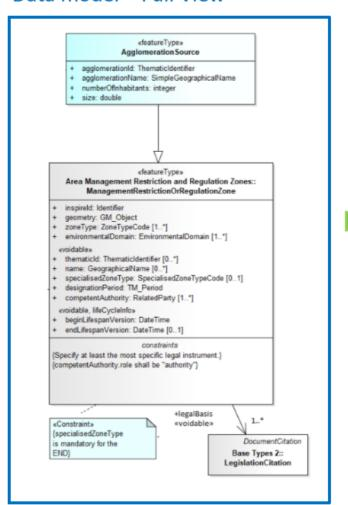
- Strategic noise maps exposure data
- Noise control programmes



# Task 3: END data modelling approach

Extended INSPIRE data models (extension guidelines, alternative simplified data types)


### Data model - Full View



Reporting content

### Data model - Streamlined View

Documentation of default values (voidable, code list values, identifier scheme (thematic identifier))



### Focus on

- END *domain-specific* requirements
- ☐ pieces of information from INSPIRE models relevant to END
- ☐ mandatory elements from INSPIRE models irrelevant to END (however useful for users outside of noise domain to easily discover/ reuse/ structure noise spatial information + needed for compliance)

### default/recommended values for INSPIRE attributes

### INSPIRE attributes values for the END and relevant encoding: xlink:href="http://inspire.ec.europa.eu/codelist/ZoneTypeCode/noiseRestrictionZone"> </zoneType> environmentalDomain xlink:href="http://inspire.ec.europa.eu/codelist/EnvironmentalDomain/noise"> </environmentalDomain> beginLifespanVersion Date and time at which this version of the spatial object was inserted or changed in the For the END purposes set to the reporting date Encoding example: <br/> nilReason (see below) The following elements are not relevant to END (but mandatory voidable in INSPIRE), a nilReason will be provided: <designationPeriod nilReason="unpopulated" xsinil="true"> </designationPeriod> <competentAuthority niReason="unpopulated" xsinil="true"></competentAuthority> legalBasis nilReason="unpopulated" xsinil="true"></legalBasis> agglomeration (didentifier --> shall be filled in with the unique code for the agglomeration defined in the guidelines

agglomeration (d.) dentifierScheme --> shall be 'EUENDCode'

when possible the inspired dlocald can be the same as agglomeration I didentifier, but if the MS have already in place different rules for INSPIRE identifiers they are free to use their own encoding.

